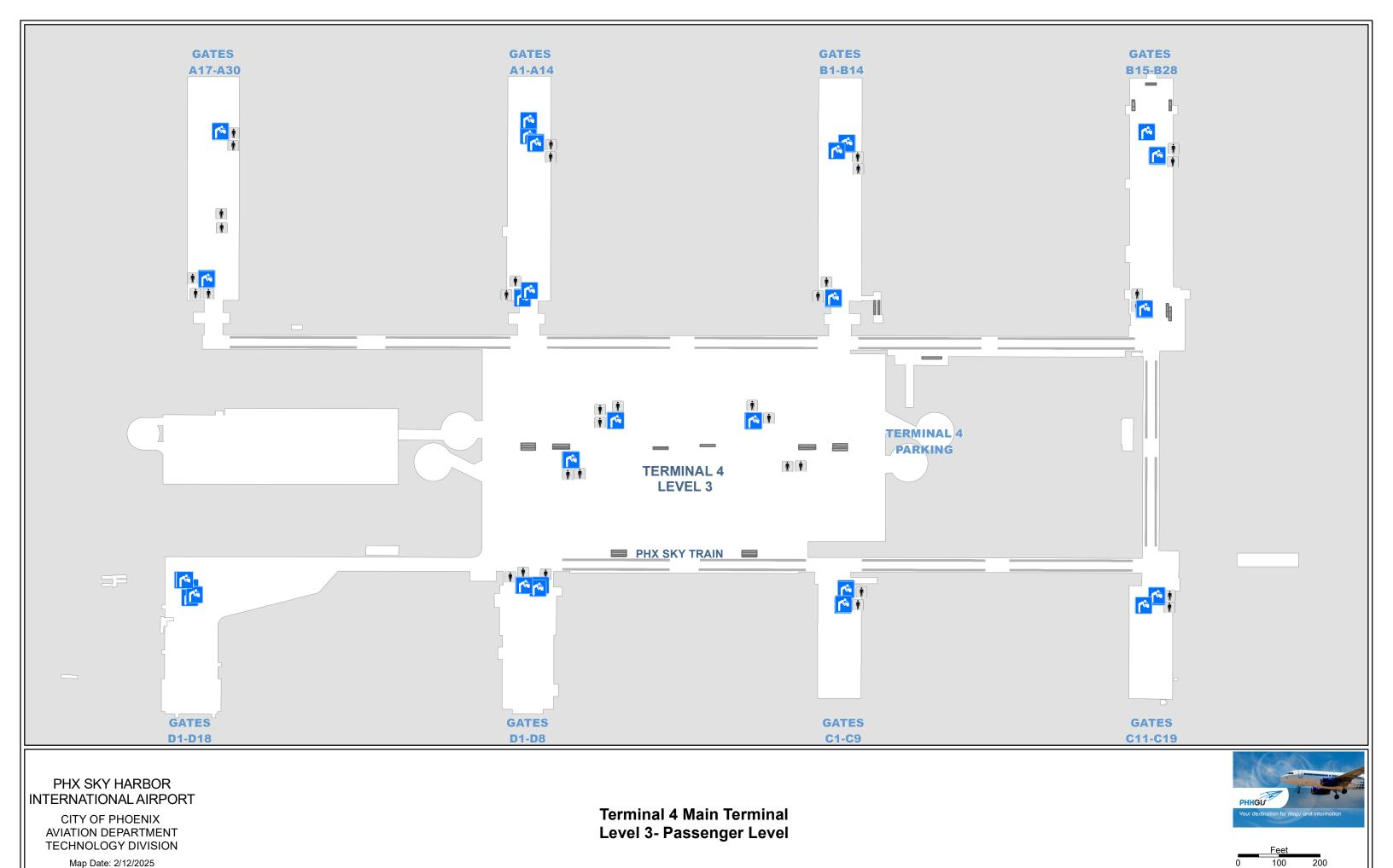


ment Path: G:\BAGIS\GIS\PROJECTS\MAP\_DATAREQUESTS\2024\PS&S\202403\_WtrFountainsFillingStnsMaps\T4\_L1.mxd \* User: 0



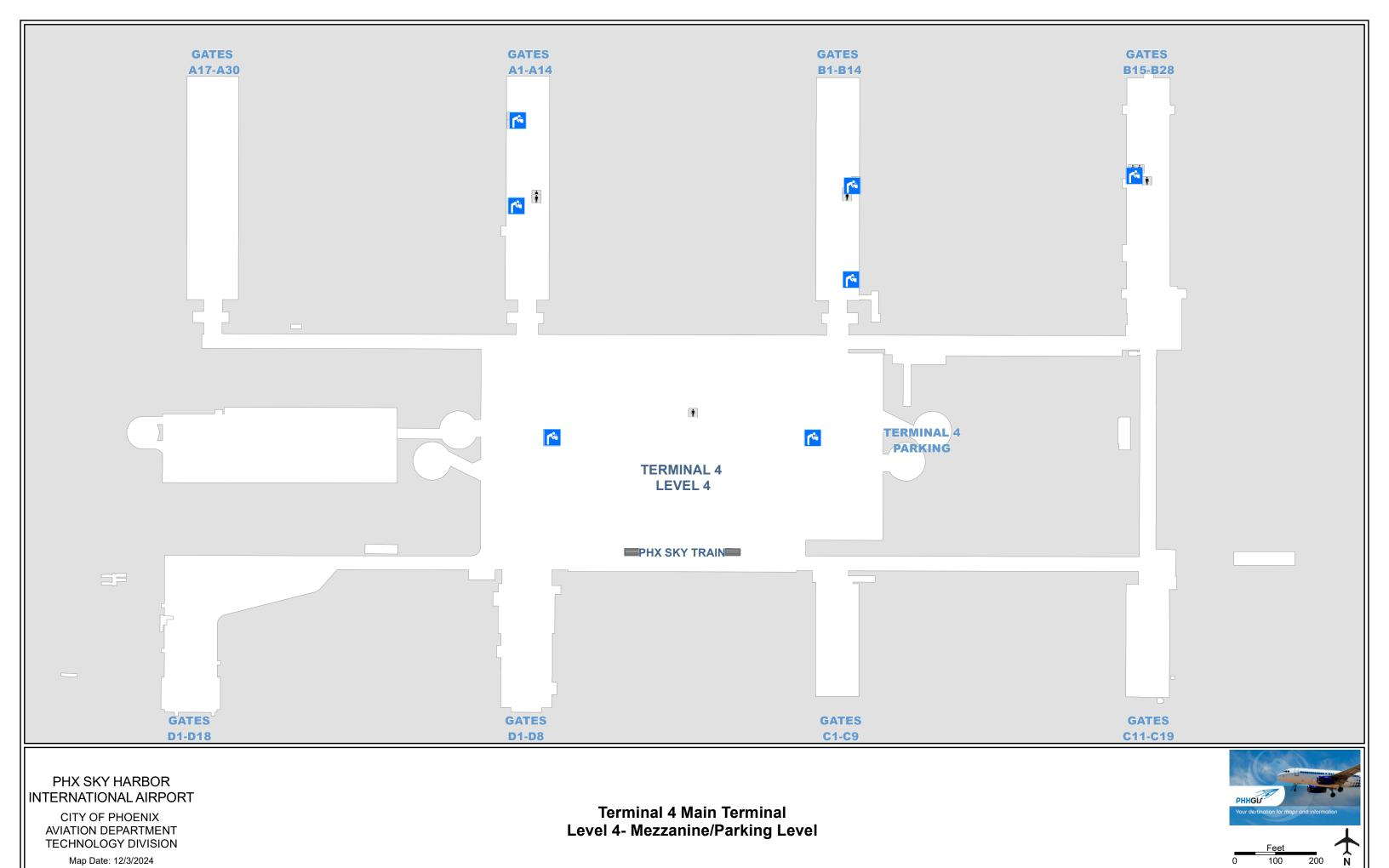
TECHNOLOGY DIVISION Map Date: 2/12/2025

Level 2- Ticketing/Apron Level



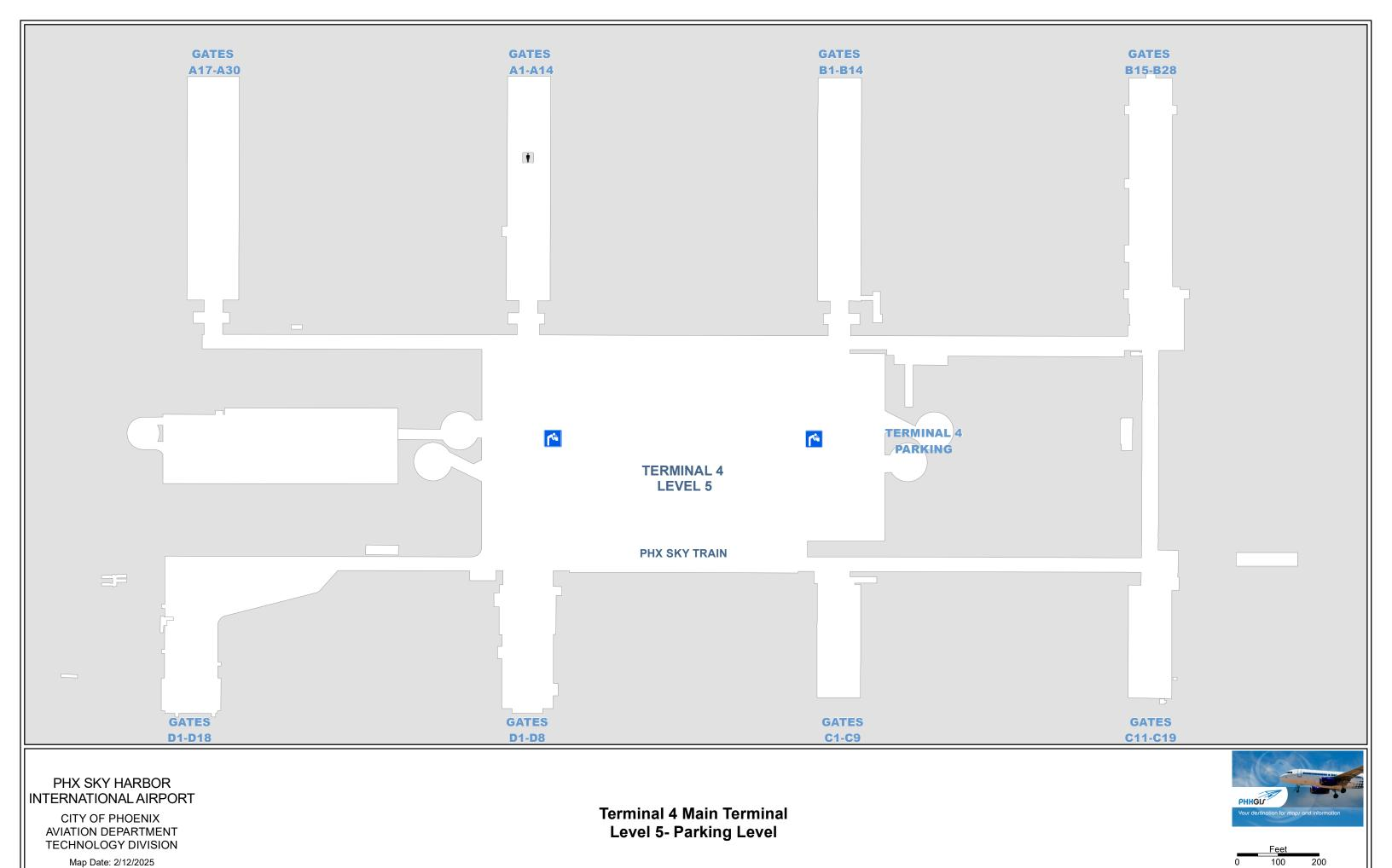
SCLAIMER: DRAWINGS AS INSTRUMENTS OF SERVICE ARE THE PROPERTY OF THE CITY OF PHOENIX AVIATION DEPARTMENT AND MAY NOT BE REPRODUCED OR MODIFIED WITHOUT THE EXPRESS WRITTEN PERMISSION OF THE CITY OF PHOENIX AVIATION DEPARTMENT DATA SOURCE: PHOENIX AVIATION GEOGRAPHIC INFORMATION SYSTEM

: G\BAGIS\GIS\PROJECTS\MAP\_DATAREQUESTS\2024\PS&S\202403\_WtrFountainsFillingStnsMaps\T4\_L3.mxd \* User: 06

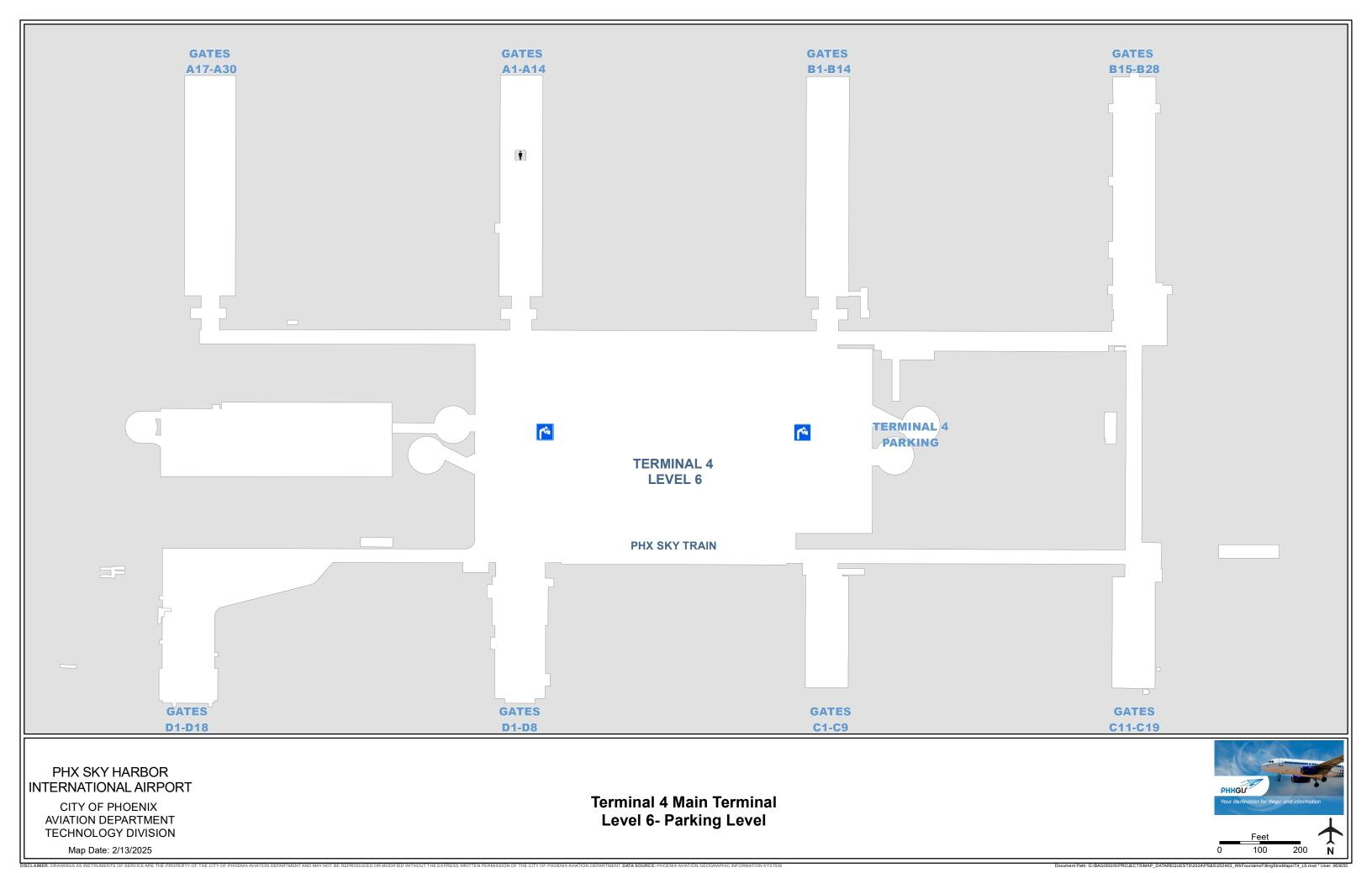


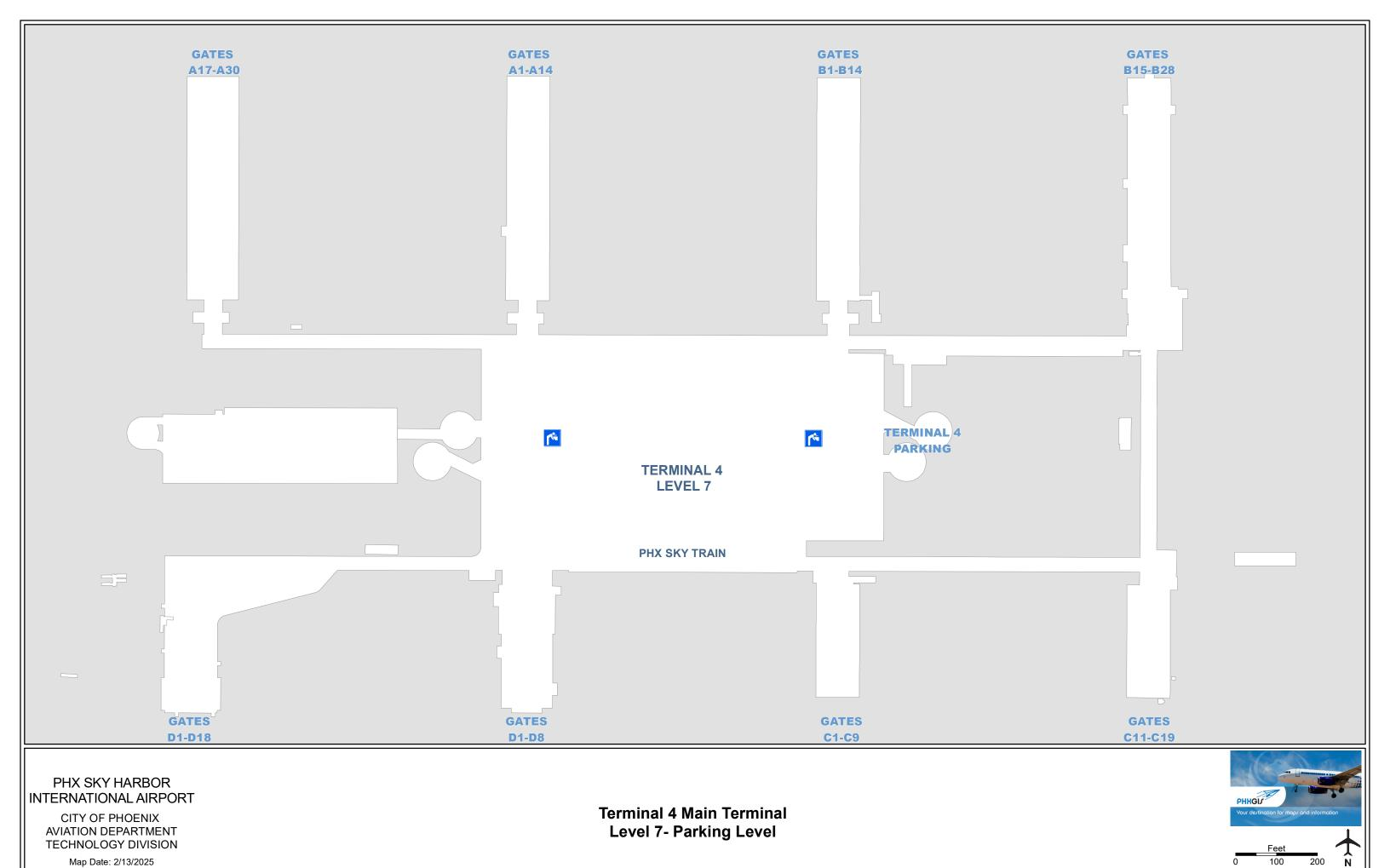
SIGLALMER: DRAWINGS AS INSTRUMENTS OF SERVICE ARE THE PROPERTY OF THE CITY OF PHOENIX AVIATION DEPARTMENT AND MAY NOT BE REPRODUCED OR MODIFIED WITHOUT THE EXPRESS WRITTEN PERMISSION OF THE CITY OF PHOENIX AVIATION DEPARTMENT. DATA SOURCE: PHOENIX AVIATION GEOGRAPHIC INFORMATION SYSTEM

Document Path: G:\BAGIS\GIS\PROJECTS\MAP\_DATAREQUESTS\2024\PS&S\202403\_WtrFountainsFillingStnsMaps\T4\_L4.mxd \* User: 00 to the control of the



cument Path: G:\BAGIS\GIS\PROJECTS\MAP\_DATAREQUESTS\2024\PS&S\202403\_WtrFountainsFillingStnsMaps\T4\_L5.mxd \* User: 063





.

WINGS AS INSTRUMENTS OF SERVICE ARE THE PROPERTY OF THE CITY OF PHOENIX AVIATION DEPARTMENT AND MAY NOT BE REPRODUCED OR MODIFIED WITHOUT THE EXPRESS WRITTEN PERMISSION OF THE CITY OF PHOENIX AVIATION DEPARTMENT. DATA SOURCE: PHOENIX AVIATION GEOGRAPHIC INFORMATION SYSTEM

